KITSAP COUNTY COMPREHENSIVE PLAN DRAFT DOCUMENTS

Kitsap County January 10, 2024

compplan@kitsap.gov

(360) 337-5777

Kcowa.us/compplan





MEETING STRUCTURE

- Hopefully, Informative Presentation
- Breakout Groups for Questions





PLANNING DOCUMENTS

- Comprehensive Plan
- Environmental Impact Statement (EIS)
- Capital Facilities Plan (CFP)
- Development Regulations



THE PLAN

- Goals and policies setting aspirational direction for County actions (to be balanced).
- Some strategies included to focus on specific efforts.
- Countywide chapters and specific Sub-Area Plans.















DRAFT KITSAP COUNTY COMPREHENSIVE

PLAN 2024

THE DRAFT EIS

Assesses impacts of proposed alternatives and potential mitigation.

- New
- Significantly adverse
- Countywide
- Planning-level analysis

Section 1.5 for summaries

DRAFT NVIRONMENTAL IMPACT STATEMENT KITSAP COUNTY

December 2023





THE CFP

Infrastructure necessary to accommodate growth based on levels of service.

- 6-year and 20-year projected need.
- Pipes, pavement and services.

DRAFT CAPITAL FACILITIES PLAN

KITSAP COUNTY

December 2023



Prepared for:

Kitsap County
Department of Community Development

Prepared by:

LDC Inc, DCG/Watershed, and Transpo, in collaboration with Kitsap County, with contributions by Cities and Special Districts



REGULATIONS

- Requirements for development consistent with the goals and polices.
- How development can occur including uses, site design, heights and other features.
- New development will likely be more intense than existing neighborhoods.

DRAFT DEVELOPMENT REGULATIONS TITLE 17 - ZONING

KITSAP COUNTY

December 2023



Prepared by:

Kitsap County

Department of Community Development



BIG TICKET TOPICS

- Meet population and employment growth targets through 2044.
- Accommodate Commerce-directed housing needs to improve affordability.
- Begin to address state climate change goals (not required until 2029 but encouraged).
- Update the Critical Areas Ordinance to meet Best Available Science.

No one issue is prioritized so balance all of them. ©

DRAFT ALTERNATIVES

- 1. No Action: All maps, policies and regulations remain as they are today with no changes proposed. Meets neither Housing nor Population Targets.
- 2. Focused Growth/Urban Center Focus: Population, housing and employment growth is focused in existing multi-family urban areas such as Silverdale, Kingston and Central Kitsap with policies to incentivize more diverse housing types such as townhomes, multi-family and cottage housing.
 Meets Commerce Housing Targets but exceeds CPP Population Targets.
- 3. Dispersed Growth: Distributes growth similar to historic trends focusing on single-family housing. Urban areas are expanded to accommodate growth and some additional rural development is allowed for housing and jobs. Additional environmental protections are included (buffers, tree retention). Meets CPP Population Targets but not Housing Targets.

STAFF REVIEW

Gap Analysis/Commerce and PSRC Checklists

Consistency with new GMA, VISION 2050 and/or CPP revisions.

Public Comment

Stakeholder and general public suggested plan and code edits.

Board Direction on Alternatives

Established zoning maps and major policies for review and analysis.



COUNTYWIDE PLANNING POLICY (CPP) TARGETS

- Consistent with VISION 2050
- Focus on Cities,
 Silverdale and
 Kingston for growth.
- Very low Rural allocation.

<u>Jurisdiction</u>	2020 Population (US Census)	2020-2044 Population Growth	2044 Population Target								
	Metropolitan Cities										
Bremerton	43,505	20,252	63,757								
Bremerton UGA	10,105	<u>2,762</u>	12,867								
	Core City										
<u>Silverdale</u>	<u>19,675</u>	<u>9,896</u>	<u>29,571</u>								
	High-Capacity Transi	t Communities									
Bainbridge Island	24,825	4,524	29,349								
Kingston	2,435	3,200	<u>5,635</u>								
Port Orchard	15,587	10,500	26,087								
Port Orchard UGA	<u>15,370</u>	<u>3,552</u>	18,922								
<u>Poulsbo</u>	<u>11,975</u>	<u>4,581</u>	<u>16,556</u>								
Poulsbo UGA	<u>528</u>	1,065	1,593								
	Urban Unincorporated										
Central Kitsap UGA	<u>24,741</u>	5,000	29,741								
Rural Areas											
Rural	106,865	5,415	112,280								

POPULATION TARGET TO CAPACITY

- Population adjusted to 2022 to compare to 2022 Land Capacity Analysis.
- Black numbers = under target. Red numbers = over target

UGA	Census Population 2020	CPP Targeted Growth 2020-2044	Adjusted Growth 2022-2044	Land Capacity Alt 1 2022	Land Capacity Alt 2 2022	Land Capacity Alt 3 2022	Growth to Land Capacity Alt 1 2022-2044	Growth to Land Capacity Alt 2 2022-2044	Growth to Land Capacity Alt 3 2022-2044
Bremerton	10,105	2,762	2,544	2,260	2,810	2,219	284	-266	325
Silverdale	19,675	9,896	9,442	7,962	15,549	11,846	1,480	-6,107	-2,404
Kingston	2,435	3,200	3,121	2,375	3,952	3,227	746	-831	-106
Poulsbo	528	1,065	1,054	974	974	1,021	80	80	33
Port Orchard	15,370	3,552	3,486	3,547	3,967	2,615	-61	-481	871
Central Kitsap	24,741	5,000	4,787	4,555	5,896	4,138	232	-1,109	649
Rural	106,865	5,415	4,391	4,391	4,391	4,391	0	0	0
Total	179,719	30,890	28,825	26,064	37,539	29,457	2,761	-8,714	-632

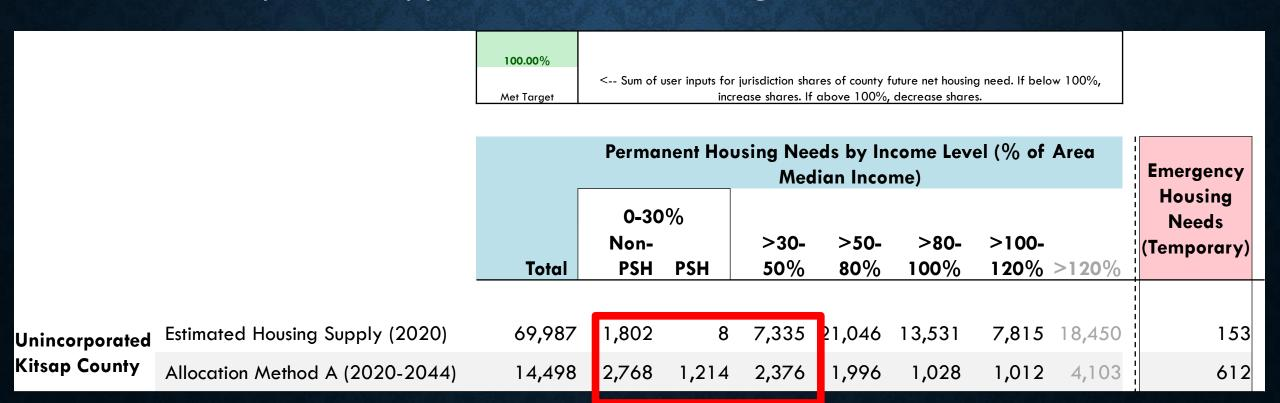
COMMERCE HOUSING NEED PROJECTIONS

- Establishes housing needs by income band.
- Higher number of units required due to expectation of decreasing household size. This affects existing housing supply as well.
- To be reflected in land capacity analysis

1		100.00%	Sum of user inputs for jurisdiction shares of county future net housing need. It below							
1		Met Target	100%, increase shares. If above 100%, decrease shares.							
1			Perm	nanent Hous	ing Needs by	Income Leve	l (% of Area	Median Income	e)	Emergency
1			0-30	%					Ì	Housing Needs
1		Total	Non-PSH	PSH	>30-50%	>50-80%	>80-100%	>100-120%	>120%	(Temporary)
Unincorporated	Estimated Housing Supply (2020)	69,987	1,802	8	7,335	21,046	13,531	7 , 815	18,450	153
Kitsap County	Allocation Method A (2020-2044)	14,498	2,768	1,214	2,376	1,996	1,028	1,012	4,103	612
Bainbridge Island	Estimated Housing Supply (2020)	11,251	331	0	331	788	1,150	2,073	6,578	0
city	Allocation Method A (2020-2044)	1 , 977	377	166	324	272	140	138	560	83
Bremerton city	Estimated Housing Supply (2020)	18,351	1,346	106	3,030	8,960	2,496	879	1,534	316
Diemenon city	Allocation Method A (2020-2044)	9,556	1,824	800	1,566	1,316	678	667	2,705	403
Pout Oughand site	Estimated Housing Supply (2020)	6,209	288	0	619	2,051	1,246	<i>717</i>	1,288	11
Port Orchard city	Allocation Method A (2020-2044)	4,943	944	414	810	680	351	345	1,399	209
Poulsbo city	Estimated Housing Supply (2020)	5,116	356	0	422	1,062	915	594	1,767	1
	Allocation Method A (2020-2044)	1,977	377	166	324	272	140	138	560	83

COMMERCE HOUSING NEED PROJECTIONS

- Commerce guidance indicated that at least all units 50% AMI and under must be multi-family or ADUs. In Kitsap, part of the units for 50-80% AMI may also need multi-family. Likely more than 7,000 units needed in LCA.
- Also, must provide opportunities for housing shelters.



HOUSING NEED TO CAPACITY

- Housing options for 50-80%.
 What multi/single family split.
- Analysis leading to a near
 50/50 split.

	KINE Z JEST BELLEVIK					
	AMI %	Housing Type	Housing Need 2044	Alternative 1	Alternative 2	Alternative 3
	0-30% Non-PSH	Multi-Family	2,768			
¥	0-30% PSH	Multi-Family	1,214			
	31-50%	Multi-Family	2,376			
	Sub-Total		6,358	1,819	7,232	3,426
	51-80%	Multi-Family, Single-Family - Attached, Cottage Housing	1,996	Multi/Single- Family Split 50/50?	Multi/Single- Family Split 50/50?	Multi/Single- Family Split 50/50?
	81-100%	Single Family – Attached and Detached	1,028			
	101-120%	Single Family - Detached	1,012			
	120%+	Single Family - Detached	4,103			
	Sub-Total		6,153	7,271	7,452	7,340
	Emergency Housing		612	612	612	612

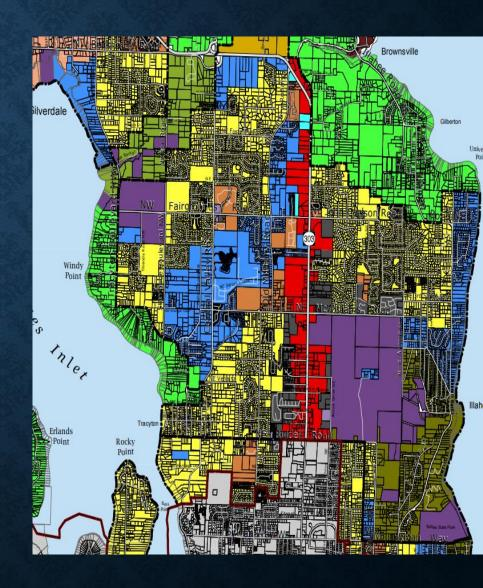
EMPLOYMENT TARGET TO CAPACITY

- Adjusted to 2022 to compare to 2022 Land Capacity Analysis.
- Black numbers = under target. Red numbers = over target

UGA	Census Employment 2020	CPP Targeted Growth 2020-2044	Adjusted Growth 2022-2044	Land Capacity Alt 1 2022	Land Capacity Alt 2 2022	Land Capacity Alt 3 2022	Growth to Land Capacity Alt 1 2022-2044	Growth to Land Capacity Alt 2 2022-2044	Growth to Land Capacity Alt 3 2022-2044
Bremerton	1,401	2,434	2,454	2,251	2,417	4,448	203	37	-1,994
Silverdale	13,281	11,416	11,023	5,055	10,847	10,455	5,968	176	568
Kingston	1,077	1,400	1,343	523	906	782	820	437	561
Poulsbo	78	97	103	90	90	90	13	13	13
Port Orchard	2,683	1,500	1,429	1,217	1,184	1,765	212	245	-336
Central Kitsap	3,985	1,470	1,380	1,499	1,329	1,349	-119	51	31
Rural	22,896	2,301	2,150	2,150	2,150	2,150	0	O	0
Total	45,401	20,618	19,882	12,785	18,923	21,039	7,097	959	-1,157

LAND USE

- Urban Growth Areas that are accessible by multi-modal transportation and include a mix of services, shopping, entertainment, recreation, educational facilities, and housing of different types and at different levels of affordability.
- Protect rural character by directing development to Urban Growth Areas.
- Provide for small agricultural activities throughout the County.
- Protect mineral and timber resource lands.
- Ensure land use decisions have equitable impacts and outcomes.
- Promote a built environment that enables healthy living.



ECONOMIC DEVELOPMENT

- Retention and recruitment of family-wage employers while leveraging the Navy's presence.
- Encourage women-, and minority-owned small businesses and start-ups
- Explore emerging industries, technologies, and services that promote environmental sustainability.
- Strategies to address and prevent commercial displacement of small minority-owned businesses.






HOUSING

- Ensure sufficient housing stock is available, affordable, and accessible at all income levels and in a variety of housing types.
- Encourage multi-family and missing-middle housing, specifically focusing on in existing centers
- Promote infill housing in Urban Growth Areas and preserve existing affordable housing stock.
- Mitigate displacement risk and ensure equitable treatment and outcomes.



ENVIRONMENT

- Emphasize the importance of the ecosystem and critical areas throughout the County.
- Ensure environmental regulations are consistent with best available science.
- Enhance urban tree canopy and recognize the benefits of urban forests (replacement or retention).
- Treat Natural Resources as an Asset, and policies that define and promote the Kitsap Natural Resource Asset Management Program (KNRAMP).




CLIMATE CHANGE (NEW)

- Establish a foundation for meeting State climate planning legislation (required by 2029).
- Reduce Greenhouse Gas Emissions.
- Adopt PSRC's VISION 2050 goal to reduce greenhouse gas emissions in the Puget Sound.
 Region to 80% below 1990 levels by the year 2050.
- Includes a Climate Resilience and Adaption Sub-Chapter, focused on various areas impacted by Climate Change, such as Public Health, Economy, Infrastructure, and Emergency Preparedness and Response.



PARKS

- Updates to existing inventories, and forecasts of future needs for active (fields, facilities) and passive recreation (trails and open space).
- Increased emphasis on support, enhancement, and use of green infrastructure.
- Increased emphasis on enhancing tree canopy in County parks.
- Explore new funding mechanisms to better support Parks development and maintenance.




TRANSPORTATION

- Serve projected growth based on the County's adopted growth targets and future planned land use map.
- Expand bicycle and pedestrian components to encourage connectivity and promote a healthy lifestyle.
- Expand transit opportunities within and between communities.
- Support electric vehicle infrastructure.
- Sets Level of Service standards to gauge the performance of the transportation system.
- Explore funding sources to support the transportation improvement plan.



CAPITAL FACILITIES

- Updates existing inventories, and forecasts of future facility needs (pipes, pavement and facilities).
- Ensures capacity and estimates funding needs for future facilities and utilities.
- Increased emphasis on public health & equity.
- Increased emphasis on support, enhancement, and use of green infrastructure.

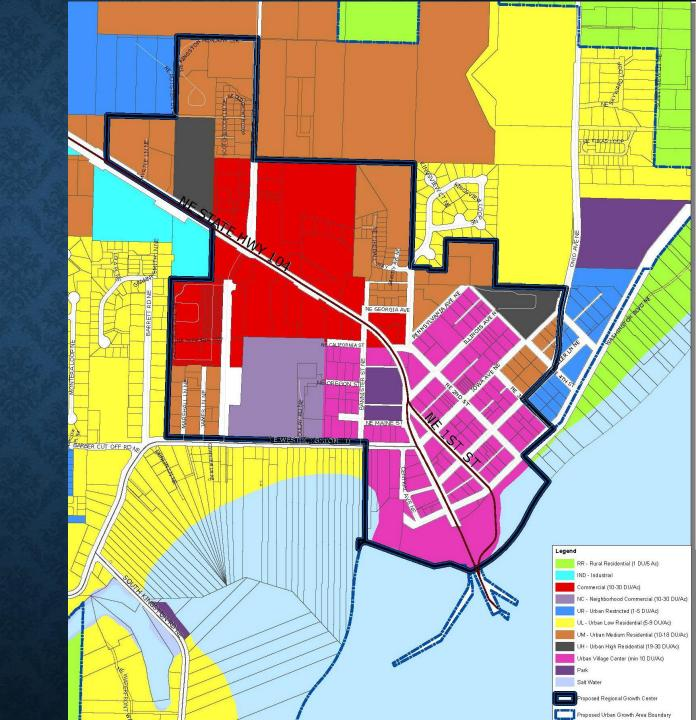


SUB-AREA PLANS

- Drafts propose no changes to Keyport, Illahee and Gorst
- Manchester and Suquamish chapters propose the removal of lot aggregation requirements to diversify housing types (Alt 3 only).
- Further public outreach expected in each to refine current community goals.
- Kingston and Silverdale are significantly revised to meet growth projections and housing needs.

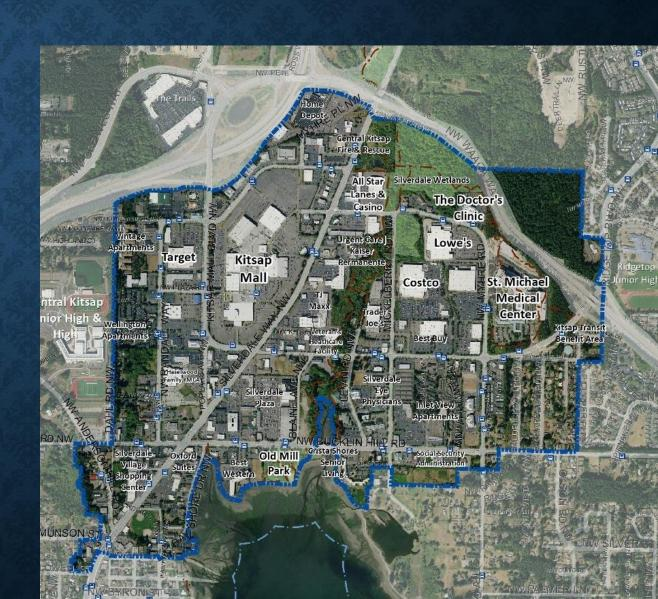
KINGSTON CENTER

- Previously designated but without a boundary.
- Focus of multi-family density increases (No max).
- Heights increased to 55 feet in Commercial zone (red)
- Different opinions of heights in UVC (pink).



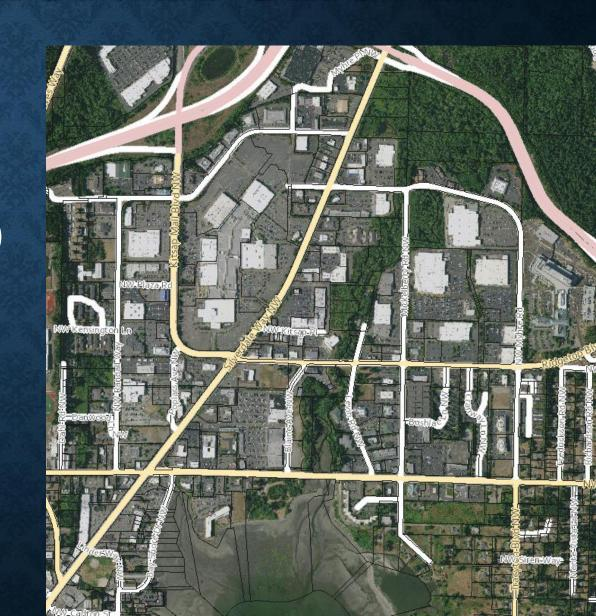
Clear Boundary

- Centers are partially based on PSRC requirements for current and future activity unit levels.
- Boundary reduced to better meet PSRC requirements.
- Silverdale is focused on the center loop south of the highways.
- Ridgetop DNR property is included.



Redevelopment focused

- Heights increased to 65-85 feet in most areas
- No max density (only limited by heights)
- Reduced parking requirements.
- Expanded SEPA exemptions consistent with state law.
- Location of future MFTE and expedited permitting for multi-family housing.
- Required frontage improvements.



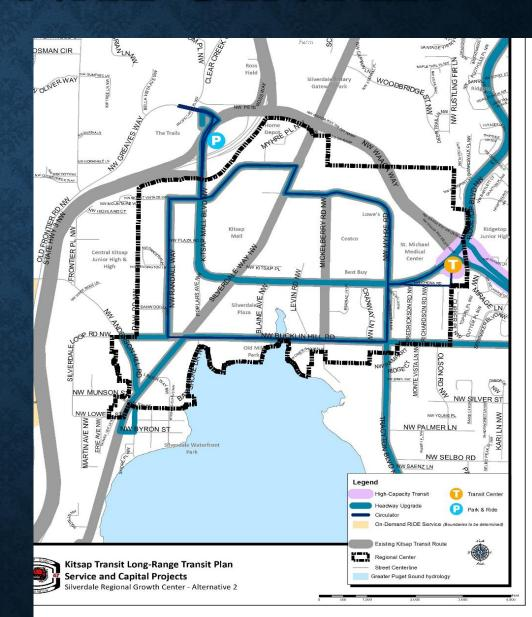
Walkability

- Existing super blocks need to be broken up.
- Plan to guide future redevelopment.
- Consistent with existing Silverdale transportation planning.



Transit Availability

- Key to success of multi-family development and walkable communities.
- Must be frequent and reliable.
- Kitsap needs significant expansion in routes and stops, primarily on our urban centers.
- Kitsap Transit must make this a priority.



CODE AMENDMENTS

- Increased densities in multi-family and commercial zones Increased densities for single family attached housing.
- Removed or reduced lot dimensions and minimum lot sizes.
- Increased height allowances.
 Higher base height and opportunities to go higher
- Reduced or removed setbacks for multi-family and single-family, attached housing.
- Increased SEPA thresholds for multi-family and single-family, attached development.

CODE AMENDMENTS

- Multi-family tax exemption analysis completed for Silverdale and Kingston. Needs legislative change to utilize.
- Alternate Planned Unit Development (PUD) code for design flexibility.
- Tree Replacement requirements based upon tree units (Alternative 2).
- Tree Retention requirements based upon % of canopy cover (Alternative 3).

DRAFT ALTERNATIVES IMPACT/NEEDS SUMMARY

- 1. No Action: Baseline impacts on the environment. Areas of development will create disturbance. Significant existing transportation needs (lane miles).
- 2. Focused Growth/Urban Center Focus: Concentrated growth better for the environment countywide but has greater impacts in centers. Less impervious surface due to vertical construction and focus on redevelopment. Little change in impacted lane miles but requires a large investment in transit.
- 3. Dispersed Growth: With greater area of UGA expansion and rural upzones, impacts to environment greater than Alt 2. Somewhat minimized by expanded buffers and tree retention. Without expanded transit but fewer trips (people/jobs), impacted lane miles is still the highest.

UPDATE SCHEDULE

- Comments on Draft EIS due January 31, 2024
- Comments on other documents due April 8, 2024
- Further public process through December 2024

Preliminary Alternative Selected	Draft Documents Released	Public Comment and Outreach for Draft Documents		Preferred Alternative Selected	Final Documents Released	Board Adoption of Plan
April 2023	December 15, 2023	December 15, 2023 - January 31, 2024	January - March 2024	April 2024	August 2024	December 2024
The County Board of Commissioners selected three preliminary land-use alternatives to review for environmental impacts.	Draft EIS, Comprehensive Plan Elements, Capital Facilities Plan, and Development Regulations released for public review.	Public comment period on the draft EIS.	 Outreach, including virtual/in person public meetings, community advisory council presentations. Briefings and work sessions with Board of County Commissioners and Planning Commission. 	The County Board of Commissioners will hold a public hearing to select a preferred alternative which will include aspects from one or all of the preliminary alternatives.	Final EIS, Comprehensive Plan Elements, Capital Facilities Plan, and Development Regulations released for public review.	The Board of County Commissioners will make a decision on the final version of the proposed Comprehensive Plan.

FUTURE MEETINGS

- January 18, 2024 Open House/Workshop
 Kitsap County Administration Building, Port Orchard
- February 13, 2024 Virtual Workshop
 Zoom
- February 22, 2024 In-Person Workshop
 Kitsap County Administration Building, Port Orchard
- March 5, 2024 Planning Commission Hearing
 Kitsap County Administration Building, Port Orchard
- April 8, 2024 Board of Commissioner Hearing
 Kitsap County Administration Building, Port Orchard

MORE INFORMATION?

Kitsap County Comprehensive Plan compplan@kitsap.gov

(360) 337-5777

Kcowa.us/compplan



