

2025 – 2030 Transportation Improvement Program (TIP)

David Forte & Melissa Mohr

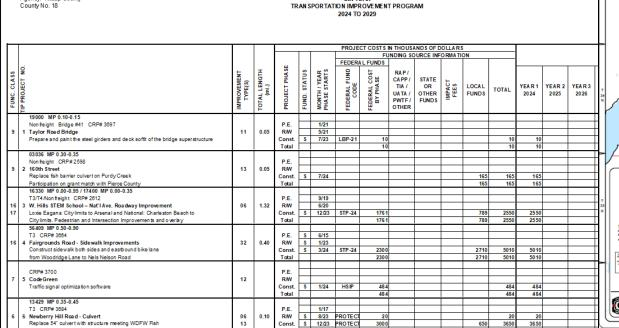
Kitsap County Public Works May 1, 2024



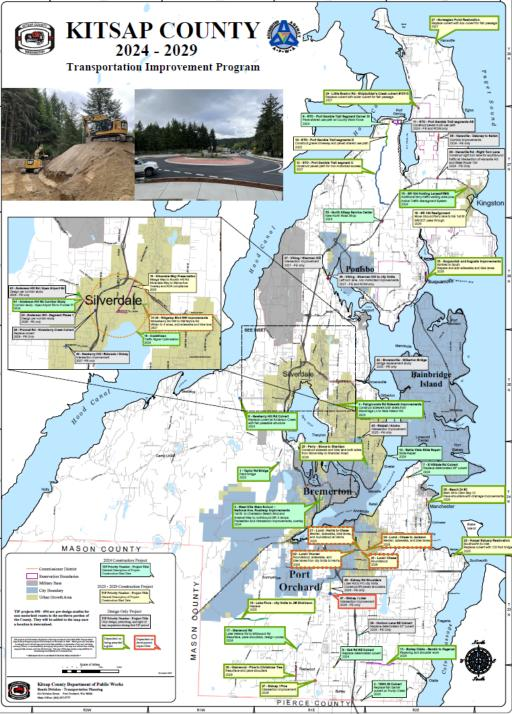
Transportation Improvement Program (TIP)

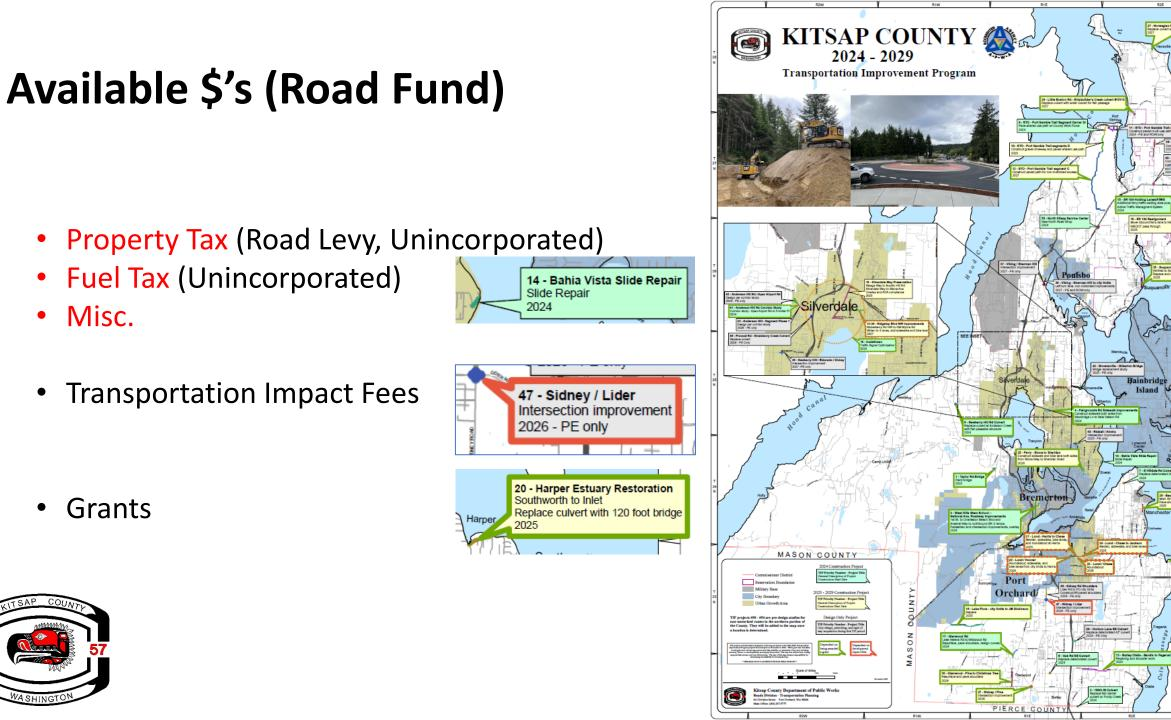
- 6-year <u>plan</u> for transportation improvement
- Identifies "Capital" (improvement) Projects
- "Constrained" must have dedicated funding

gency: Kitsap County



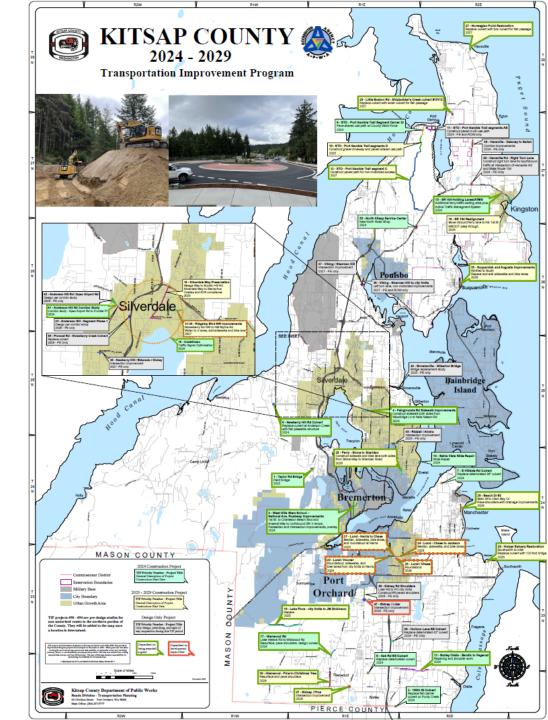
SIX YEAR





Project Identification

- "Tier 2" Projects
- Updated "deficiency lists" safety, congestion
- Public suggestions





www.Kitsap.gov/pw



Plan Your Project

- > Call Before You Dig
- Connect to Sewer
- Decant Facility Use
- > Rain Gardens
- > Right of Way Permits
- Roads Standards
- Road Vacations
- > Title VI
- Transportation Improvement Plan
- > Water Purveyor Discharge

http://kcowa.us/tip



Roads Division

Transportation Improvement Program (TIP) & Annual Construction Program

Public Works prepares the Six-Year Transportation Improvement Program (TIP) and Annual Construction Program to update and coordinate the County's future plans for road and transportation improvements.

Prior to the adoption of the TIP, the Board of County Commissioners conducts formal public hearings so the public can provide input and suggestions for projects.

Six-Year Transportation Improvement Program Resolution 2023-2028

Annual Road Program Resolution 2023

Annual Bridge Report 2022

TIP Map for 2023-2028

TIP Project Evaluation Process: An evaluation system is used for the selection of transportation projects for funding in the County's TIP program. Projects that are placed into the process are scored and ranked using objective criteria. These criteria include safety and/or capacity needs, structural condition, availability of funding, and timing of the funding, especially for State and Federally funded programs.

Project Evaluation System

To Submit A Transportation Project Idea

Transportation Planning

Learn more about the Transportation Planning Section and view associated planning documents.

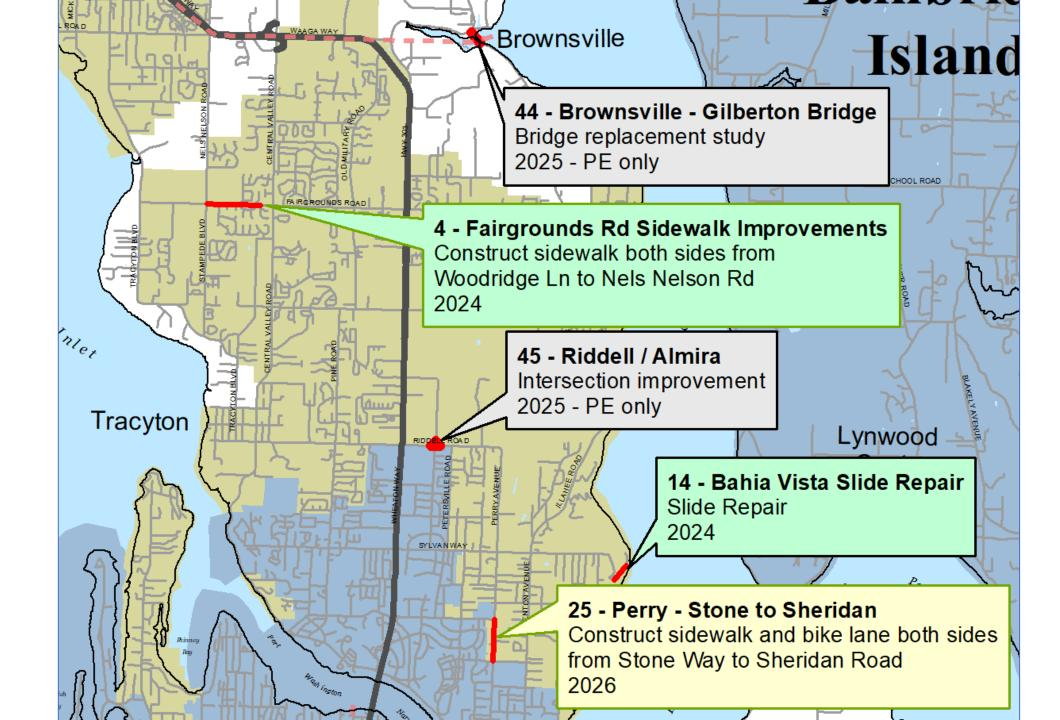
<u>Competitive</u> Project Selection

- Projects are scored and ranked
- Apply available \$'s
 - Type of available \$'s impact project selection
 - Project delivery scheduled
- Board of County Commissions

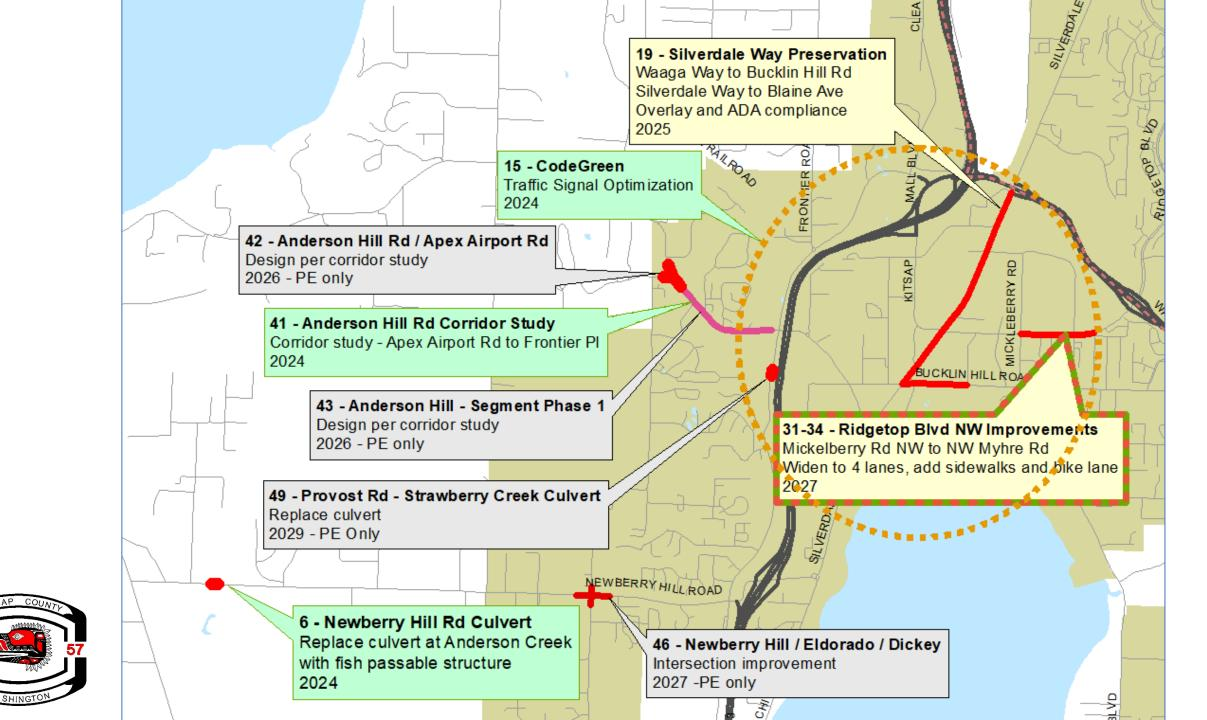




Kitsap County Public Works Transportation Project Evaluation System 2017







Kitsap County Public Works Project Pages

Public Works Projects in Your Neighborhood

ater Solid Waster

| kitsap road projects | × 🌷 💽 | | | | | | | | |
|---|-------|--|--|--|--|--|--|--|--|
| All Images News Videos Maps : More | | | | | | | | | |
| About 664,000 results (0.26 seconds) | | | | | | | | | |
| ArcGIS Online https://kitsap-county-projects-pages-kitcowa.hub.arcgis.com | | | | | | | | | |
| Mttps://kitsap-county-projects-pages-kitcowa.hub.arcgis.com Kitsap County Projects Pages | | | | | | | | | |
| Kitsap County Public Works plans and implements projects for roads, sewer, stormwater, and solid waste. Use the map below to find a capital project in your | | | | | | | | | |



https://kitsap-county-projects-pages-kitcowa.hub.arcgis.com/



Roads

Select an option 💉 GO

The Road Report

| ~ | Road name | Road St | atus Parameters | Location | Date work begins | Date work er | nds Reason | Impact | Comments, notes or other information | |
|------------|------------------------------------|---|--|-------------------------------------|------------------|--------------|-------------|--|--|--|
| | Anderson Hill Re Rd | | ted from | Rising Hill Ln to Mountain Vista Ln | 4/30/2024 | 5/1/2024 | Maintenance | Moderate delays between 5 and 10 minutes | Travel Way Paving -Flaggers Present, Moderate Delay | |
| | Clear Creek Rd | Restric | ted from | Pioneer Hill to Mountain View | 5/1/2024 | 5/3/2024 | Maintenance | Moderate delays between 5 and 10 minutes | Shoulder Maintenance -Flaggers Present, moderate delays. | |
| | | | kitsap road work | | | × 🌷 | | | | |
| | All Images Maps Videos News : More | | | | | | | | | |
| | | | About 763,000 results (0.24 seconds) | | | | | | | |
| | | | Kitsap County (.gov) https://www.kitsap.gov > services > Pages > Roads | | | | | | | |
| | | | Roads | | | | | | | |
| | | Work zone will consist of a single lane closure with traffic alternating one-way , controlled by flaggers. Central. Lake Helena Rd SW, Restricted, between. JM | | | | | | | | |
| | | 57 | ArcGIS Online https://kitsap-county-projects-pages-kitcowa.hub.arcgis.com | | | | https://www | .kitsap.gov/s | services/Pages/Roads.aspx | |
| WASHINGTON | | | Kitsap County Projects Pages Kitsap County Public Works plans and implements projects for roads, sewer, stormwater, and solid waste. Use the map below to find a capital project in your | | | | | | | |



Thank You www.Kitsap.gov/pw

David Forte & Melissa Mohr

Kitsap County Public Works

dforte@kitsap.gov

